RIEGL VZ-400i

- high laser pulse repetition rate of up to 1.2 MHz
- high speed data acquisition with up to 500,000 measurements/sec
- eye safe operation at Laser Class 1
- wide field of view 100°x360°
- range up to 800 m, accuracy 5 mm
- high accuracy, high precision ranging based on echo digitization, online waveform processing, and multiple-time-around processing
- innovative processing architecture for data acquisition and simultaneous geo-referencing in real-time
- automatic on-board registration
- simultaneous image and scan data acquisition
- user-developed apps via python software
- cloud connectivity via Wi-Fi and 3G/4G LTE
- fully compatible with the RIEGL VMZ Hybrid Mobile Laser Mapping System
- multiple target capability
- optional waveform data output
- orientation sensor for pose estimation
- integrated GNSS receiver

The *RIEGL* VZ-400i is a cutting-edge 3D Laser Scanning System which combines a future-oriented, innovative new processing architecture and internet connectivity with *RIEGL*'s latest waveform processing LiDAR technology.

This real-time data flow is enabled through dual processing platforms: a dedicated processing system for simultaneous acquisition of scan data and image data, waveform processing and system operations, and a second processing platform which enables automatic on-board registration, geo-referencing, and analysis to be executed in parallel. The VZ-400i provides an integrated 3G/4G LTE modem, Wi-Fi, and Ethernet communications hardware.

With its integrated orientation sensor (MEMS IMU, compass, and barometer), the VZ-400i's up to 1200 kHz pulse repetition rate can be fully utilized in many environments and orientations. The system provides a high range of flexibility by supporting numerous external peripherals and accessories via its integrated USB ports and stable mounting points.

Typical applications include

- As-Built Surveying
- Architecture & Facade Measurement
- Archeology & Cultural Heritage Documentation
- Building Infrastructure Management (BIM)
- Forensics & Crash Scene Investigation
- City Modeling
- Tunnel Surveying
- Civil Engineering
- Forestry
- Research
- Monitoring

visit our website www.riegl.com





RIEGL VZ®-400i Optional Equipment and Software

Camera Option

A high-precision mount enables the **integration of an optional DSLR camera**. The camera can be easily integrated into the mount by means of two screws. Precise position and orientation of the camera is enabled by three supporting points. Power supply and a USB interface are provided via the scanner directly. The combination of scanner, software, and camera results in photorealistic 3D data, exact identification of details, positions, and distance measurements,

as well as a re-creation of any virtual point of view. A new feature enables the acquisition of images simultaneously during scanning and thus, reduces the time for handling a scan position drastically.

GNSS Receiver Options

- >> RTK capability by using of:
 - RIEGL VZ-i GNSS RTK Receiver, recommended base station via LoRa radio (up to 10 km), network, or NTRIP/TCP
 - GNSS correction service via internet
- >> external GNSS Receiver with Bluetooth



RIEGL offers a lightweight carbon tripod to support a quick and smooth workflow in data acquisition.

Power Supply via Rechargeable Batteries

The *RIEGL* VZ-400i can be connected to the following optionally available rechargeable batteries:

- >> RIEGL Add-On Rechargeable Li-Ion Battery RBLI 2900 (3 X 99 Wh)
- >> RIEGL Add-On Rechargeable NiMH Battery RBNE 2210 (205 Wh)
- >> NiMH Battery (235 Wh)

Use of other battery types to be discussed with RIEGL support.



recommended base station EMLID REACH RS2





RIEGL Add-On Rechargeable Li-Ion Battery RBLI 2900





RIEGL Add-On NiMH Rechargeable Battery RBNE 2210

Waveform Data Output Option

The digitized echo signals, also known as full waveform data, acquired by the RIEGL VZ-400i are the basis for waveform analysis. This data is provided via

the optionally available waveform data output and accessible with the associated *RIEGL* software library RiWAVELib for advanced research and analysis of digital waveform data samples acquired in multiple-target situations.

RIEGL Software Packages

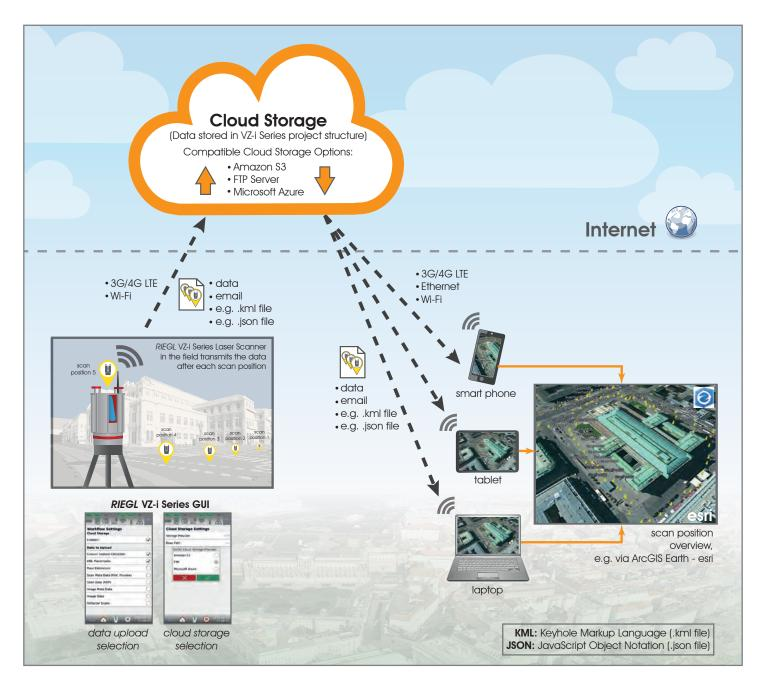
- >> RiSCAN PRO standard processing software for efficient data acquisition and registration in terrestrial laser scanning
- >> **RiSOLVE**for automatic registration, colorization, and 2D-map generation
- >> RIMINING
 optimized workflow for open-pit mining



The RIEGL VZ-i Series provides cloud connectivity via either the 3G/4G LTE, Wi-Fi network, or LAN.

The content uploaded to, stored in, and downloaded from the cloud, as well as the appropriate cloud storage provider or FTP server are user definable. The defined data then is transferred to the cloud after finishing each scan.

Supported cloud storage currently includes Amazon S3 and Microsoft Azure.



Transferable data includes:

- >> the scanner's position in WGS84 geographic coordinates as *.kml and *.json
- >> scan data preview as *.png image
- >> thumb-nails of the images as *.jpg
- >> scan data as *.rxp
- >> image data as *.jpg
- >> error messages

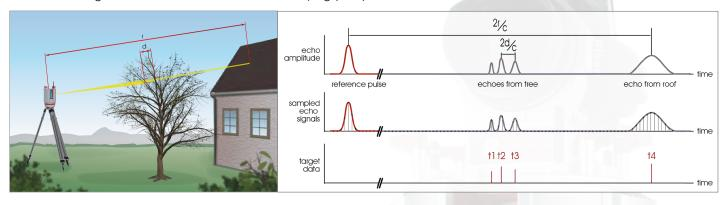
Please note: Adequate data transmission bandwidth is required.

RIEGL VZ®-400i Highly Informative Scan Data

RIEGL's sophisticated LiDAR technology is the basis for highly informative scan data. Every laser pulse received provides several attributes in addition to the range measurement information. By using different features and filters provided with the scanner's software, this information can be used to significantly improve the informative content of point clouds.

Multi Target Capability - the Basis for High Penetration Capability

Utilizing the pulsed time-of-flight method for laser range measurements, the VZ-400i enables determination of the range to all targets a single laser pulse is interacting with. Depending on the measurement program used, the maximum number of targets, which can be detected, is varying (4-15).



Pulse Shape Deviation Output

Even if the distance between two targets is too short to discriminate between the two echoes, valuable information about the pulse shape of the return pulse is given. That allows to discriminate whether the return echo originates from a single target or from two nearby targets. A simple thresholding with respect to the pulse shape information can remove most of the "invalid" points and keep only the reliable "real" targets.



original data




automatic selection of "invalid" points using the pulse shape deviation attribute information



data after elimination of the "invalid" points

Calibrated Reflectance Output

This feature allows displaying the scan data colored by range-independent reflectance of the scanned object for better data classification.



point cloud colored by the range-depending amplitude



point cloud colored by the range-independent reflectance

Rain and Haze Penetration

Using deviation and reflectance filters, range measurements caused by rain drops and haze can be identified, selected, or deleted, resulting in a clear and clean point cloud of the relevant szene.



scanning in the rain



point cloud before filter application



automatically cleaned-up point cloud

VZ-400i – a NEW Standard in User-Friendliness

Operation & Remote Control

- >> Easy Operation of the *RIEGL* VZ-400i with the integrated Graphical User Interface (GUI) via touchscreen.
- >> Remote control via *RIEGL* VZ-i Series App on your device. The GUI of the laser scanner will be displayed on the screen of your smart device.

 Connect localy or from anywhere in the world.

The App is available for iOS (iPhone, iPad, iPad Touch), Android and Windows PC (32 and 64 Bit).





RIEGL VZ-i Series App

Download now!

Scanner Motion Detection

Several pre-defined data acquisition workflows (e.g. Default, Forensics, OneTouch) are available. These **pre-defined workflows** allow the operation of the scanner by pushing just one icon on the screen per scan position. Once the tripod is re-arranged, a new scan position will automatically be generated. Modifications or creations of individual workflows to meet user specific requirements are possible.



select the appropriate scanning parameters and start the first scan



move the scanner to the next scan position



to start the next scan just press the START-button

User Applications

User developed applications (written in python software language) for further improvement of processing of surveying missions can be uploaded into the scanner.



RIEGL VMZ Hybrid Mobile Laser Mapping System


Mobilization of the RIEGL VZ-400i

The *RIEGL* VMZ Hybrid Mobile Laser Mapping System with fully integrated IMU/GNSS unit supports the VZ-400i scanner for kinematic data acquisition. A well proven platform design enables quick transition from mobile to terrestrial applications, and vice versa, without losing system calibration. Flexible installation options and fully integrated optional cameras complement this user-friendly solution.



Automatic On-board Registration

Matching point clouds of different scan positions (registration), has always been one of the most time-consuming tasks during the post processing of 3D scanning projects.



Scan data of a power plant, height scaled with grayscale overlay based on reflection

With two processors on-board, the *RIEGL* VZ-400i is able to perform different processes in real-time such as automatic on-board registration in parallel to the scan data acquisition.

Processor 1

- scan data acquisition
- simultanous acquisition of photographs during scanning
- pose estimation (using GNSS/IMU/environment sensors)

Processor 2

- conversion of scan data into RIEGL data base
- on-board multiple time around resolution
- registration of scan data as a background process



RIEGL RISCAN PRO / RISOLVE Software

RISCAN PRO / RISOLVE enables a fully automatic registration and colorization of scan data. This stream-lined process enables an efficient and fast workflow to acquire, register and colorize 3D scan data. With additional tools for filtering, scene animation and measurements, a rapid turnaround of critical information is enabled.

Field Experience

The VZ-400i's high performance scanning technology provides high pulse repetition rates and high line scan speeds as well as user-friendliness, enabling a significant reduction of the scanning time in the field.


1 operator 8 hours

500+ scans


More than 500 scans (50mdeg) of approx. 5 km of downtown streets with adjoining buildings have been taken by just one operator within 8 hours of full acquisiton time in the field. The mission was executed during night, the data of the whole scene was acquired by taking individual scan positions with approx. 10 m distance in between.



RIEGL VZ-400i night scan



overview of scan positions (colored dots)

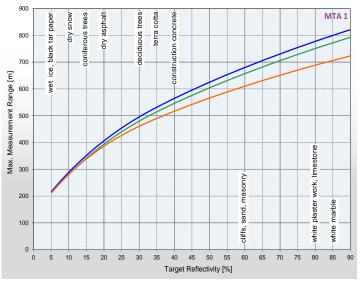




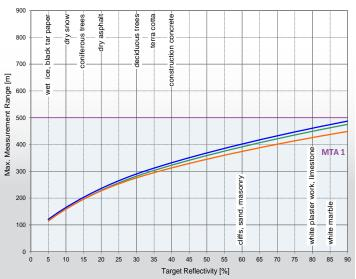
scan data detail, reflectance-scaled

standard clear atmosphere: visibility 23 km
clear atmosphere: visibility 15 km
light haze: visibility 8 km

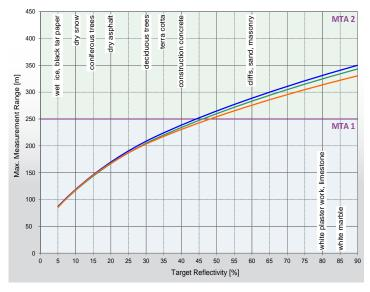
100 kHz Laser Pulse Repetition Rate



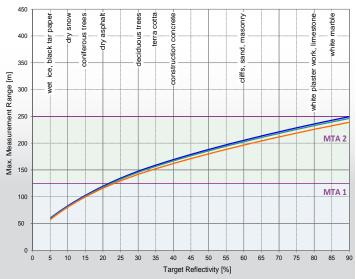
300 kHz Laser Pulse Repetition Rate



600 kHz Laser Pulse Repetition Rate



1200 kHz Laser Pulse Repetition Rate



The following conditions are assumed:

- flat target larger than the footprint of the laser beam
- perpendicular angle of incidence
- average brightness
- ambiguity resolved by post processing within RiSCAN PRO

MTA (Multiple Time Around) zones:

MTA 1: no ambiguity / 1 pulse "in the air" MTA 2: 2 pulses "in the air"

Operating Elements and Connectors RIEGL VZ®-400i



Ø 172 206 WLAN antennas (2x, female)

GNSS antenna

3G/4G LTE antennas (2x, male)

carrying handles (2x)

high-resolution (800x480px) 5" color display with touchscreen

All dimensions in mm.

Communication and Interfaces

LAN port 10/100/1000 MBit/sec

 integrated WLAN interface with high-gain MIMO antennas

 integrated multi-mode cellular module available for different regions¹⁾ with MIMO 3G/4G LTE antennas

 GigE and USB for connecting an external digital camera

connector for GNSS antenna

two external power supply ports

 connector for external GNSS receiver and synchronization (1PPS)

• Bluetooth connection to GNSS receiver

mounting threads inserts (2x)

mounting points (3x) for external digital camera

connector for external GNSS receiver

interface for external camera: GigE, USB, power supply, trigger, exposure time

connector for GNSS antenna (internal receiver)

desiccant cartridge

WLAN antennas (2x)

Nano SIM card holder


3G/4G LTE antennas (2x)

1) available for North America, Europe/APAC, Japan, or South America/APAC

Scan Data Storage

• internal 1 TB SSD (Solid State Disc) 900 GB useable

 external storage devices (SDXC cards up to 512 GBytes or USB flash drives)



SDXC card slot for external storage devices

USB connector

connectors for power supply and LAN interface 10/100/1000 MBit/sec, power off/on button

Technical Data RIEGL VZ®-400i

Laser Product Classification

Class 1 Laser Product according to IEC 60825-1:2014

The following clause applies for instruments delivered into the United States: Complies with 21 CFR 1040 10 and 1040 11 except for conformance with IEC 60825-1 Ed.3., as described in Laser Notice No. 56, dated May 8, 2019.



Range Measurement Performance 1)

Measuring Principle / Mode of Operation

time of flight measurement, echo signal digitization, online waveform processing, multiple-time-around processing, full waveform export capability (optional) / single pulse ranging

Laser Pulse Repetition Rate PRR (peak) 2) 3)	100 kHz	300 kHz	600 kHz	1200 kHz
Effective Measurement Rate (meas./sec) 2)	42,000	125,000	250,000	500,000
Max. Measurement Range $^{4)}$ natural targets $\rho \geq 90$ % natural targets $\rho \geq 20$ %	800 m 400 m	480 m 230 m	350 m 160 m	250 m 120 m
Minimum Range	1.5 m	1.2 m	0.5 m ⁵⁾	0.5 m ⁵⁾
Max. Number of Targets per Pulse 6)	15	15	8	4

5 mm

3 mm

near infrared

0.35 mrad 10)

Accuracy 7) 9) Precision 8) 9)

Laser Wavelength Laser Beam Divergence

- With online waveform processing.
 Rounded values.
 In order to minimize multiple-time-around issues it is crucial to carefully select the laser pulse repetition rate according to the application in question.
 Typical values for average conditions. Maximum range is specified for flat targets with size in excess of the laser beam diameter, perpendicular angle of incidence, and for atmospheric visibility of 23 km. In bright sunlight, the max. range is shorter than under overcast sky.

Minimum range specified for vertical zenith angles from 30 deg to 120 deg, resp. 90° vertical field of view. If more than one target is hit, the total laser transmitter power is split and, accordingly, the achieveable range is reduced.

Accuracy is the degree of conformity of a measured quantity to its actual (true) value.

Precision, also called reproducibility or repeatability, is the degree to which further measurements show

the same result.

9) One sigma @ 100 m range under *RIEGL* test conditions.

10) Measured at the 1/e² points. 0.35 mrad corresponds to an increase of 35 mm of beam diameter.

Scanner Performance

Scan Angle Range Scanning Mechanism Scan Speed

Angular Step Width $^{11)}$ Δ ϑ (vertical), Δ φ (horizontal)

Angle Measurement Resolution

Orientation Sensors

GNSS Receiver Laser Plummet Internal Sync Timer Scan Sync (optional) Waveform Data Output (optional) Cloud Storage Automatic On-board Registration per 100 m distance.

Vertical (Line) Scan total 100° (+60° / -40°) rotating multi-facet mirror 3 lines/sec to 240 lines/sec $0.0007^{\circ} \leq \Delta \ \vartheta \leq 0.6^{\circ}$ between consecutive laser shots

better 0.0007° (2.5 arcsec)

max. 360° rotating head 0°/sec to 150°/sec 12) $0.0015^{\circ} \leq \Delta \; \phi \leq 0.62^{\circ}$ between consecutive scan lines

Horizontal (Frame) Scan

better 0.0005° (1.8 arcsec)

integrated 3-axis accelerometer, 3-axis gyroscope, 3-axis magnetometer (compass), barometer

integrated L1, concurrent reception of GPS, GLONASS, Beidou

integrated, for real-time synchronized time stamping of scan data scanner rotation synchronization for operating several scanners providing digitized echo signal information for specific target echoes Amazon S3, FTP-Server, Microsoft Azure

automatic scan data registration as background process

11) Selectable.

General Technical Data

Power Supply Input Voltage / Consumption External Power Supply

Main Dimensions Weight Humidity **Protection Class** Temperature Range

Storage Operation

Low Temperature Operation 13)

12) Frame scan can be disabled, providing 2D scanner operation

11 - 34 V DC / typ. 65 W (max. 83 W)

up to two independent external power sources can be connected for uninterrupted operation, in addition to the RIEGL add-on NiMH battery 206 mm x 346 mm (width x height) approx. 9.7 kg (with antennas) max. 80 % non condensing @ +31°C

IP64, dust- and splash-proof

 -10° C up to $+50^{\circ}$ C

0°C up to +40°C: standard operation

-20°C: continuous scanning operation if instrument is powered on while internal temperature is at or above 0°C and still air

-40°C: scanning operation for about 20 minutes if instrument is powered on while internal temperature is at or above 15°C and still air

13) Insulating the scanner with appropriate material will enable operation at even lower temperatures.



RIEGL Laser Measurement Systems GmbH

Riedenburgstraße 48 3580 Horn, Austria Phone: +43 2982 4211 office@riegl.co.at | www.riegl.com RIEGL USA Inc. | info@rieglusa.com | www.rieglusa.com

RIEGL Japan Ltd. | info@riegl-japan.co.jp | www.riegl-japan.co.jp

RIEGL China Ltd. | info@riegl.cn | www.riegl.cn

RIEGL Australia Pty Ltd. | info@riegl.com.au | www.riegl.com

